PETROGRAPHIC CHARACTERISTICS OF SELECTED TERTIARY COALS FROM WESTERN INDONESIA ACCORDING TO THEIR GEOLOGICAL ASPECTS

KARAKTERISTIK PETROGRAFIS BATUBARA TERSIER INDONESIA BAGIAN BARAT BERDASARKAN ASPEK-ASPEK GEOLOGISNYA

BINARKO SANTOSO

Research & Development Centre for Mineral and Coal Technology Jalan Jenderal Sudirman 623 Bandung 40211 Ph. (+6222) 6030483, Fax. (+6222) 6003373 e-mail: <u>binarkos@tekmira.esdm.go.id</u>

ABSTRACT

Selected Tertiary coals from the western part of Indonesia (Sumatera, Kalimantan and Java) indicate similarities and differences in type and rank characteristics. These coals reflect their geological setting, particularly for intrusive and stratigraphic aspects. Type and rank of the coals were assessed by petrographic examination. The coals are mainly dominated by vitrinite, common liptinite and rare inertinite and mineral matter. Vitrinite macerals are dominated detrovitrinite and telovitrinite. Resinite, cutinite and suberinite are the dominant liptinite macerals in the coals. Inertinite macerals in the coals consist of semifusinite, sclerotinite and inertodetrinite. The type differences largely reflect climatic influence and differences. The high vitrinite reflectance of the coals is a result of higher regional coalification levels in the basins associated with greater cover and effects of igneous intrusions.

Keywords: coal, maceral, type, rank, western Indonesia.

ABSTRAK

Percontoh-percontoh batubara yang terdapat di Indonesia bagian barat (Sumatera, Kalimantan dan Jawa) mengindikasikan kesamaan dan perbedaan dalam karakteristik jenis dan peringkatnya. Karakteristik petrografis batubara ini mencerminkan kondisi tataan kondisi geologisnya, terutama aspek intrusif dan startigrafisnya. Batubara Indonesia ini didominasi oleh vitrinit, liptinit, sedikit inertinit dan mineral. Maseral vitrinit didominasi oleh detrovitrinit dan telovitrinit. Resinit, kutinit dan suberinit merupakan maseral yang dominan di kelompok maseral liptinit. Maseral inertinit dalam batubara ini terdiri atas semifusinit, sklerotinit dan inertodetrinit. Perbedaan jenis batubara ini diakibatkan oleh pengaruh iklim dan perbedaan kondisi pembentukan gambut. Meskipun memperlihatkan sejarah geologis yang pendek, batubara ini menunjukkan keberagaman reflektan vitrinitnya. Reflektan batubara yang tinggi merupakan hasil tingkat pembatubaraan regional yang lebih tinggi dalam cekungan yang berasosiasi dengan lapisan batuan penutupnya dan efek intrusi batuan beku.

Kata kunci: batubara, maseral, jenis, peringkat, Indonesia bagian barat

INTRODUCTION

Most of the Tertiary (Palaeogene and Neogene) Indonesian coals dominated by low-rank and vitrinite-rich coals (Santoso and

Daulay, 2007, 2008; Daulay and Santoso, 2008; Belkin *et al.*, 2009; Santoso, 2010, 2011, 2015; Widodo *et al.*, 2010; Susilawati *et al.*, 2015; Friederich, Moore and Flores, 2016). Geologically, Tertiary coal deposits in

Sumatera and Java are intruded by igneous namely andesite and rocks. diorite, respectively (Darman, 2000; Daulay and Santoso, 2008; Daulay et al., 2010; Santoso, 2010; Hartono, 2012). It is predicted that probably the coals have various ranks and maceral composition. In addition, the age factor, namely Palaeogene and Neogene. can explain different coal rank due to cover or stratigraphic aspect. In this paper, a serious attempt was made to analyze these phenomena. Moreover, this paper can contribute Indonesia's coal petrographic data, particularly for assessing the utilization potential of the coals.

This study is aimed at obtaining aspects as follows:

- to determine type and rank characteristics of a representative suite of selected Tertiary western Indonesian (Sumatera, Kalimantan and Java) coals;
- to establish the patterns of variation of type and rank;
- to examine the relation of type and rank to the geologic setting, particularly intrusive and stratigraphic aspects.

To achieve these aims, analyses of maceral and mineral matter of major coalfields of western Indonesia, including Ombilin, Bukit Asam, East and South Kalimantan and western Java, were carried out in this study.

METHODOLOGY

The samples studied (10 samples from Ombilin, 116 samples from Bukit Asam, 40 samples from East and South Kalimantan, and 28 samples from Java coalfields) were obtained from Indonesia's Tertiary coalfields (Figure 1). Sampling was based on the procedure of the Australian Standard (Australian Standard, 1998, 2000).

All samples were examined in both reflected white light and reflected ultraviolet-violet light excitation. Maceral analvses were determined in oil immersion by reflected plane polarized light at a magnification of Polarized light was essential for x500. examination of thermally altered samples. The liptinite (exinite) group of macerals was studied using ultraviolet-violet light excitation at a magnification of x500. Fluorescence examination was conducted using a Leitz Orthoplan microscope. The orthoplan microscope fitted with a Leitz Vario-Orthomat camera that incorporates a 5 to 12.5x zoom was used for all photography.

Reflectance measurements were carried out using a Leitz Ortholux I microscope fitted with a Leitz MPV 1 microphotometer. The microphotometer was calibrated against synthetic garnet standards of 0.917% and 1.726% reflectance and s synthetic spinel of 0.413% reflectance. The galvanometer was set to provide a reading of one-half the reflectances multiplied by 100.

Normal point count techniques were used for maceral analyses. Approximately 500 points were counted for each maceral analysis. After completion of the analysis of each individual maceral, maceral group or mineral was expressed as a percentage of the points recorded. Each point could be examined in reflected white light and fluorescence mode.

practice The normal of reflectance measurement was to rotate the stage of the microscope to obtain a maximum reading and then rotate the stage about 180° for the second maximum reading. The acceptable maximum pairs were averaged to give the mean maximum vitrinite reflectance in oil immersion (referred to herein as Rvmax). Reflectance measurements were made on vitrinite because it undergoes consistently changes with rank. It shows some inherent variability in reflectance according to type. It is the most abundant maceral in most coals and occurs as relatively large particles and accordingly enabling easy measurements.

GEOLOGICAL SETTING

It is usually acknowledged that the physiographic setting of the Indonesian archipelago is dominated by continental shelf regions, namely Sunda and Sahul Shelf. The Sunda Shelf area lies in the west and the Sahul Shelf in the east, separated by a geologically complex region of deep sea basins and island arcs. Both shelf areas comprising intensely deformed pre-Tertiary sedimentary and crystalline igneous and metamorphic rocks have been tectonically stable since Tertiary time. The islands of Sumatera, Kalimantan and Java are physiographically attached to the Sunda Shelf of the Asian continent (Figure 2; Darman, 2000).



Figure 1. Locality map of Indonesian coalfields (1. Bukit Asam, 2. Ombilin, 3. East Kalimantan, 4. South Kalimantan, and 5. Western Java coalfields)

Global tectonics concepts have been used by some authors (Koesoemadinata, 1978; Katili, 1980; Darman, 2000), to explain the structural and tectonic development of Indonesian regions. The Indonesian islands are considered as the result of interactions between three crustal blocks, namely: the Indian Ocean-Australian, the Pacific and the Eurasian plates. Indonesia is tectonically divided into western Indonesia (Sumatera, Java, Kalimantan and western Sulawesi) and eastern Indonesia (eastern Sulawesi, Moluccas and western Papua). One of the major differences between western and eastern Indonesia is the presence throughout eastern Indonesia of Permian and Mesozoic strata. This is not the case in western Indonesia.

A. Sumatera

The structural development of Sumatera is generally attributed to the interaction of two major crustal plates, namely: the Southeast Asian plate (Sunda Shelf) and the Indian Ocean plate (Darman, 2000). This interaction caused strong deformation of the Mesozoic and Palaeozoic complexes of the Barisan Range that is located on the western side of Sumatera. East of the range, along the western edge of the Sunda Shelf, a series of Tertiary basins were developed, one of these being the South Sumatera Basin. The intermontane Ombilin Basin is developed in the western part of the island.

In association with coal deposition, the most important sedimentary basins are Palaeogene intermontane basins, Neogene back-deep basins and Neogene deltaic basins (Koesoemadinata, 1978; Amijaya and Littke, 2006; Susilawati and Ward, Daulay, 2006: Santoso and 2007: Sosrowidjojo and Saghafi, 2009). Coal seams deposited within the Palaeogene intermontane basins are interbedded with lacustrine, fluviatile, alluvial plain and near shore deposits (Santoso and Daulay, 2007; Daulay and Santoso, 2008). The coal seams tend to be limited in lateral extent, but numerous seams are present within the coal measure sequence.

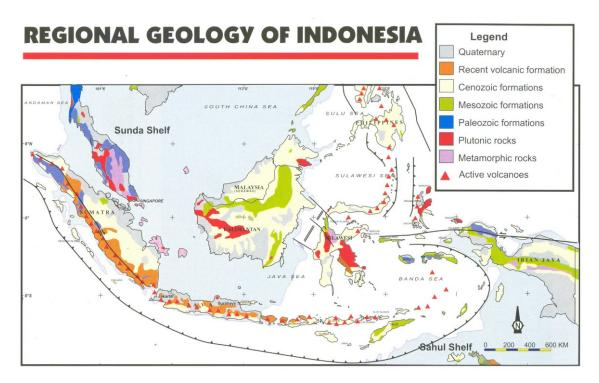


Figure 2. Geology of Indonesia (Darman and Sidi, 2000)

basinal back-deep Neogene basin Α developed where marine clastic sedimentation occurred above the Palaeogene sediments, forming some local basal unconformities (Daulay and Santoso, 2008). This marine sedimentation cycle terminated with a regressive sequence where vast swampy areas developed to result in extensive coal deposits like in South Sumatera basinal area. The coal deposition occurred in a paralic to a limnic and brackish environment.

Palaeogene/Ombilin Coalfield

The Ombilin Coalfield is located on the northwest margin of the Eocene Ombilin Basin in West Sumatera Province. The basin is structurally controlled by wrench faulting that is related to the Great Sumatera Fault Zone (Santoso and Daulay, 2007; Daulay and Santoso, 2008; Santoso, 2015).

The Palaeogene cycle of sedimentation in the Ombilin Basin represents the initial terrestrial phase of the Tertiary sequence (Santoso and Daulay, 2007; Daulay and Santoso, 2008). The Palaeogene sequence was deposited in an intermontane basin that developed at the beginning of the Tertiary when the pre-Tertiary landmass was blockfaulted into grabens. The graben-like basin was filled from all sides by alluvial fans, whilst several lakes existed in the central basin. The basin became an alluvial valley with meandering rivers followed by a braided river before it was folded and uplifted in the Early Miocene. A number of anticlines and synclines are present in the basin.

The coal measures occur in two stratigraphic units, which are the Sawahlunto and Sawahtambang Formations (Daulay dan Santoso, 2008; Santoso dan Daulay, 2007 Figure 3). Three coal seams occur in the Sawahlunto Formation. A detailed stratigraphic sequence of the coal measures is provided in Figure 4. Coal seams of the Sawahtambang Formation are exposed in the southeastern part of the basin. The coal seams are very thin (15-18 cm thick within the coal measure sequence.).

EPOCH	LITHOLOGY	FORM	ATION	THICK- NESS(M)		
QUATERNARY	GRAVELS Sands Clays	ALLU	VIUM	_		
EARLY	CALCAREOUS CLAYSTONES	ОМВ	BILIN	50-200		
MIOCENE	CLASTONES MARLS CLAYSTONES COALS	PORO MEMBER	SAWAHTAMBANG			
OLIGOCENE	CUALS		HTAI	500-1000		
	CONGLOMERATES SILTSTONES CLAYSTONES	RASAU MEMBER	SAWA			
EOCENE	SANDSTONES SILTSTONES CLAYSTONES COALS	SAWA	ILUNTO	100-200		
PALAEOCENE	SANDSTONES SHALES SANDSTONES MARLS BRECCIAS CONGLOMERATES	SANGKA REWANG BRANI		REWANG		200-400
PRE TERTIARY	VOLCANIC ROCKS LIMESTONES	SILUNG	GKANG	-		

Figure 3. Stratigraphy of the Ombilin Basin (Daulay and Santoso, 2008)

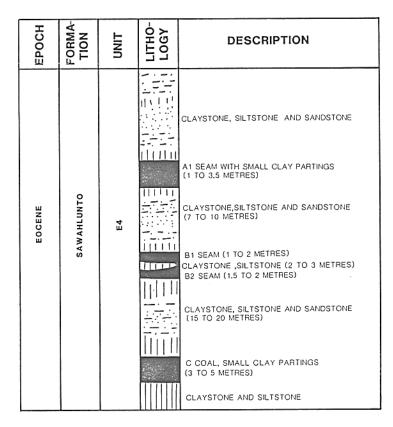


Figure 4. Stratigraphic sequence of the Ombilin coal measures (Daulay and Santoso, 2008)

Neogene/Bukit Asam Coalfield

Tertiary sediments of the Bukit Asam area were deposited in the South Sumatera Basin. The regional stratigraphy of the South Sumatera coal province is described by Amijaya dan Littke (2006), Susilawati dan Ward (2006) and Sosrowidjojo dan Saghafi (2009) as illustrated in Figure 5.

		GRO- UP	FORMA TION	LITHOLOGY	DESCRIPTION	THICK- NESS (M)		
	TEF		ALLU- VIUM		PUMICE, ACID TUFF	0-20		
LL LL			KASAI	**************************************	TUFF, TUFFACEOUS CLAY AND AGGLOMERATE	50-100		
PLIOCENE		PALEMBANG	MUARA ENIM		CLAYSTONE AND COAL	450-750		
	LATE	BLUISH CLAYSTONE AND GLAUCONITIC		800-1000				
MIOCENE	MIDDLE		GUMAI		GREEN-BLUE CLAYSTONE WITH NODULE BEARING SANDSTONE LOCAL THIN LIMESTONE AND SHALE	300-450		
	EARLY	relisa	BATURAJA		LIMESTONE PLATFORM AND REEF FACIES SHALE	40-160		
	u N	Ē	TALANG AKAR		SANDSTONE AND COMPACT SHALY SANDSTONE,THIN COAL	200-860		
	m Oligocene	Ганат			RED CLAYSTONE, TUFF AND SANDSTONE LOCALLY HARDENED BY INTRUSIONS	0-637		
		-TERTI	ARY	1	SCHIST ,PHYLLITE ,SLATE,MARBLE			
	TUFF CLAYSTONE SANDSTONE LIMESTONE COAL							

Figure 5. Stratigraphy of the South Sumatera Basin (Amijaya and Littke, 2006; Susilawati and Ward, 2006; Sosrowidjojo and Saghafi, 2009)

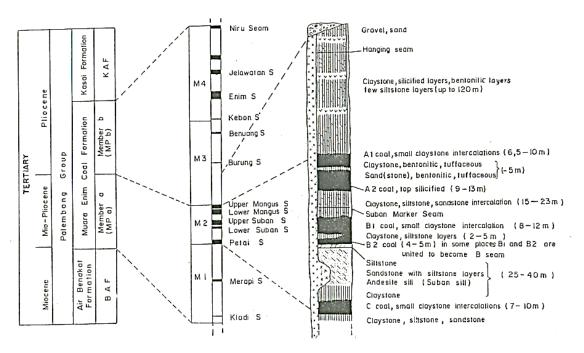


Figure 6. Stratigraphy of the Bukit Asam area (Amijaya and Littke, 2006; Susilawati and Ward, 2006; Sosrowidjojo and Saghafi, 2009)

The workable coal measures of the South Sumatera Basin are developed in Muara Enim Formation as shown in Figure 6 (Amijaya and Littke, 2006; Susilawati and Ward, 2006; Sosrowidjojo and Saghafi, 2009). The thickness of the Late Miocene-Pliocene Muara Enim Formation is 450-750 meters. These authors believed that six major coal seams and several thin coal seams are present in the Bukit Asam area. The Bukit Asam coals are autochthonous in origin. Seat earth (claystone) occur at the base of the seams.

B. Kalimantan

In eastern Kalimantan, marginal basins developed as the result of Miocene rifting of Sulawesi from Kalimantan (Darman, 2000). Two large deltas prograded from the Sunda Landmass in the west over the oceanic crust of the Makassar Strait.

An overall westward marine transgression prevailed in the northwest Kutai Basin until Late Oligocene when orogenic activity and the initial emergence of the Kuching High reversed the direction of shoreline migration. In the central Kutai Basin, marine transgression was dominant through the Early-Middle Miocene. Koesoemadinata (1978) suggested that the deposition of coal occurred in a deltaic environment.

During Late Miocene, uplift of the Meratus Mountain divided the southern Kutai Basin into the Barito and Pasir Basins. Stratigraphic sequence of the Kutai Basin proposed by Santoso dan Daulay (2005a, 2005b) is shown in Figure 7.

Palaeogene coals

Palaeogene coal measures are present in the Pasir (East Kalimantan: Santoso, 2011) and Kalimantan; Santoso dan Barito (South Daulay, 2005a) Basins. Three coal seams resting on pre-Tertiary ultramafic rocks and mudstone or conglomerate are recognized in the Pasir Basin. Tanjung Formation (Middle the oldest Tertiary Eocene) that is sedimentary section in the Barito Basin (Figure 8) consists of sandstones, shales, conglomerates and coal seams. Santoso dan Daulay (2005a) reported that the Tanjung Formation was laid down in fresh to brackish water and deltaic environments. with increasing marine influence in the younger sediments. Five coal seams are present.

INDONESIAN MINING JOURNAL	Vol. 20, No. 1	, April 2017 : 1 - 30
---------------------------	----------------	-----------------------

E	POCH	FORMATION	LITHOLOGY	THICKNESS (m)
Quaternary	Pleistocene	Alluvium	Sands Silts Clays	-
	Pliocene	Kampung Baru	Sandstones Siltstones Mudstones Coals	900
Tertiary	Middle to Late Miocene	Balikpapan	Sandstones Coals Limestones	3,000
	Early Miocene	Pulubalang	Mudstones Limestones Sandstones	2,750
	Oligocene	Pamaluan	Sandstones	-

Figure 7. Tertiary stratigraphy of Kutai Basin (Santoso and Daulay, 2005b, 2005c)

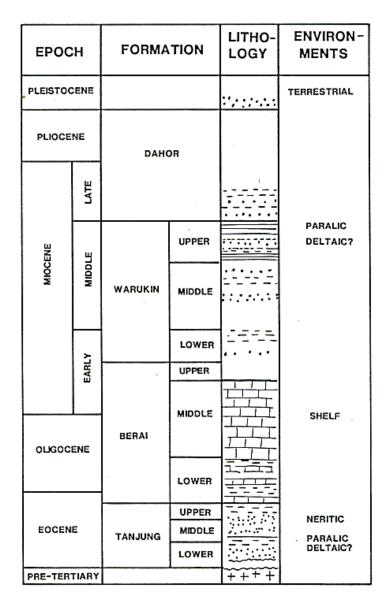


Figure 8. Stratigraphic column of Barito Basin (Santoso and Daulay, 2005c)

Neogene coals

Neogene coal measures are present in the Kutai and Barito Basins (Santoso and Daulay, 2005c; Daulay, Santoso and Ningrum, 2015). The principal coal-bearing strata in the Kutai Basin are the Early Miocene Pamaluan and Pulubalang Formations and the Miocene to Pliocene Balikpapan and Kampungbaru Formations. In the west and south of Samarinda, the Pulubalang Formation comprises a series of limestone lenses, calcareous mudstone and thin sandstones that are essentially marine. The overlying Lower Balikpapan Formation consists of a series of coal measures that are indicative of deltaic environment (Santoso and Daulay, 2005c; Moore, Bowe and Nas, 2014). The Upper Balikpapan Formation contains a greater proportion of sandstone, the deltaic sequence becoming more strongly influenced by fluvial processes. In the Barito Basin, thick beds (up to 3 meters) of Neogene coals are widespread in the paralic Warukin and Dahor Formations.

C. Java

Palaeogene and Neogene coals are not well developed in Java (Koesoemadinata, 1978; Santoso and Daulay, 2005a, 2007; Santoso, 2010). Terrestrial pre-transgressive sedimentation occurred in Banten only (Bayah and Cimandiri areas), and resulted in coal deposition; whereas in Central and East Java, sedimentation was associated with a marine transgression that occurred over the pre-Tertiary basement. The Palaeogene coals are included in a monotonous series of quartz sandstones (partly conglomeratic) claystones of Bayah and Formation 1978; Santoso, 2010; (Koesoemadinata, Santoso dan Daulay, 2007, 2005c; Figure 9). The Eocene sediments are strongly folded particularly in the Cimandiri area. In this area, the coal seams reach dips up to 90°. Some small andesitic intrusions occur in Cimandiri. The coal seams seldom exceed a thickness of one meter, and exceptionally are two meters in thickness.

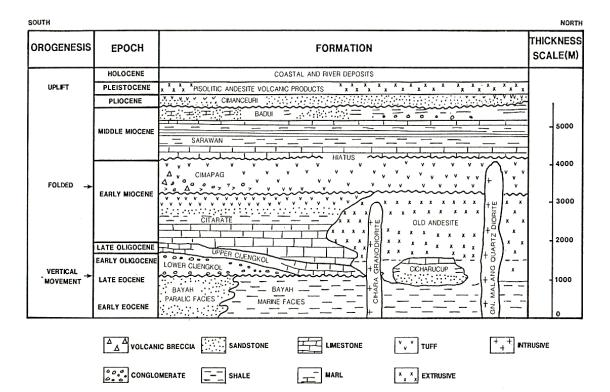


Figure 9. Stratigraphic diagram of the Banten area (Koesoemadinata, 1978; Santoso and Daulay, 2005a, 2007; Santoso, 2010).

Some authors like Koesoemadinata (1978), Santoso dan Daulay (2005c) and Santoso (2010) reported that up to nine coal seams occur in some sections. In some localities, the coals are highly lenticular. No reliable index-strata are available for correlation of the various coal measures. The Neogene coal seams take place in an upper Miocene tuffaceous series that consists of sandstones, mudstones, conglomerates, pumiceous and quartz-bearing tuffs and tuff-breccias.

RESULTS AND DISCUSSION

Results

A. Sumatera

The Sumatran Tertiary coals consist mainly of vitrinite and liptinite macerals. Vitrinite consists essentially of the interbedded detrovitrinite matrix and telovitrinite bands. Gelovitrinite, including corpovitrinite and porigelinite, occurs throughout the coals. Liptinite consists of resinite, cutinite, suberinite, sporinite, liptodetrinite, fluorinite and exsudatinite. Alginite is present in the Ombilin coals. Inertinite is rarely present in Sumatran coals. Approximately 50% of the inertinite is semifusinite and the rest is sclerotinite, inertodetrinite and rare fusinite.

The Sumatran coals have a low mineral matter content that is less than 5% including mainly pyrite and clay. Pyrite occurs as fine grains throughout the coals. Clay occurs mostly as fine-grained inclusions dispersed throughout the coals. Clay infills plant cell cavities, usually in vitrinite.

Reflectance studies of Sumatran Tertiary coals reveal that the coals range from brown coals through to anthracite stages. In normal, rank increases with the depth of burial and geothermal gradient in the Sumatran coal-bearing basins. However, some coal seams in Ombilin and Bukit Asam Coalfields exhibit abnormally high vitrinite reflectances due to the proximity of andesite intrusions. The Ombilin coals not affected by contact alteration are hiah volatile bituminous rank; whereas thermally altered coals are anthracite. The Bukit Asam coals not affected by contact alteration range from brown coal to subbituminous coal rank. The Bukit Asam thermally altered coals range from high volatile bituminous through to semi-anthracite and anthracite. The higher rank of the Ombilin coals compared with the Bukit Asam coals is due to their different thermal history with higher temperatures acting over longer periods at Ombilin.

Coal type

Palaeogene/Ombilin

The Palaeogene Ombilin coals are composed largely of vitrinite and liptinite with inertinite being rare. Thermally affected coals commonly contain high vitrinite and rare inertinite, but no recognizable liptinite.

The vitrinite content in Ombilin coals has a range between 80% and 96% with an average of 90% (Table 1). Detrovitrinite forms a matrix for isolated thin bands of telovitrinite and for liptinite. The detrovitrinite matrix comprises more than 50% of the total vitrinite in most of the coals. Gelovitrinite (mainly corpovitrinite and porigelinite) occurs throughout the coals that are commonly associated with suberinite.

The liptinite content ranges from 2% to 14% with an average of 6%. Cutinite (Figures 10a and 10b), resinite and liptodetrinite are the dominant liptinite macerals. However, suberinite and sporinite are dominant in some occurrences. Fluorinite, exsudatinite and alginite occur in few coals and are rare.

Inertinite is a minor constituent in the Ombilin coals. The inertinite content varies between a trace and 6% with an average of 2%. Sclerotinite is the dominant inertinite group maceral and consists of sclerotia. Semifusinite occurs as thin layers and rarely as isolated lenses in a detrovitrinite matrix. Inertodetrinite constitutes 1% of the coals. It occurs angular and irregular forms disseminated throughout the coals.

Mineral matter includes mainly clay and pyrite and is rare in the Ombilin coals. It usually constitutes a trace to 1%, although some coals contain more than 3%. Most of the mineral matter occurs as pods disseminated throughout the coals. Framboidal pyrite is common in the thinner seam.

In summary, the liptinite and inertinite contents of the Ombilin coals are systematically related to the vitrinite content.

The liptinite and inertinite contents decrease with increase in the vitrinite content. The liptinite content is not related to the inertinite content.

Neogene/Bukit Asam

Vitrinite, liptinite and inertinite occur in the Bukit Asam coals. Each coal seam has a similarity of maceral composition. Due to the thermal effects of an intrusion, the coals are divided into unaffected and heat affected coals. Both unaffected and affected coals have different maceral compositions. Vitrinite content of the Neogene Bukit Asam coals unaffected by contact alteration varies from 76% to 96% with an average of 87% (Appendix 1). It typically occurs as a matrix of detrovitrinite, thin layers or small lenses of telovitrinite associated with liptinite and inertinite (Figures 11a and 11b). Some of the telovitrinite cell lumens are infilled with fluorinite or resinite. In some cases, they are filled by clay minerals. Gelovitrinite is scattered throughout the coals.

		VI	TRIN	ITE ('	%)	IN	IERTI	NITE (%)	LIPTINITE (%)			MM	
	SEAM	Τv	Dv	Gv	Tot	Sf	Scl	Inert	Tot	Res	Cut	Sub	Tot	- (%)
Tanah Hitam	А	47	33	5	85	-	tr	tr	tr	-	6	3	9	1
o/c	~	21	57	10	88	-	-	-	-	-	1	tr	1	tr
		23	51	8	82	tr	tr	tr	tr	1	5	2	8	3
		23	50	13	86	tr	tr	tr	tr	tr	4	4	8	1
Sawah Rasau	А	29 19	56 58	10 10	95 87	tr -	tr tr	1 tr	1 tr	tr tr	1 5	tr 1	1 6	tr 1
u/g		37	49	10	96	-	1	1	2	tr	1	tr	1	-
		38	48	5	91	tr	2	1	3	1	2	tr	3	1
Tanah Hitam		24	51	9	84	tr	tr	1	1	1	1	1	3	3
	B1	24	49	16	89	1	1	1	3	1	tr	tr	1	2
		19	58	13	90	tr	2	1	3	1	1	tr	2	1
Sawah Rasau	B1	14	65	5	84	tr	1	tr	1	tr	4	tr	4	6
u/g		23	60	9	92	tr	1	1	2	1	2	tr	3	1
Tanah Hitam	B2	19	65	9	93	1	2	1	4	1	tr	tr	1	tr
o/c		28	51	11	90	tr	1	1	2	tr	4	1	5	1
Sawah Rasau	DO	17	68	7	92	1	1	1	3	1	4	tr	5	tr
u/g	B2	66 19	25 61	5 5	96 85	- tr	tr 1	tr -	tr 1	1 tr	1 3	tr -	2 3	1 3
·		41	47	7	95	tr	-	1	1	1	1	1	3	 tr
		41	47 49	1	95 92	tr	-	1	2	-	3	1	4	tr
DUZ		39	42	14	95	-	tr	-	tr	tr	3	tr	3	-
BH7 Parambahan	В	23	57	8	88	1	2	1	4	1	2	-	3	3
Falambanan		26	54	6	86	1	2	1	4	tr	5	tr	5	3
		40	41	9	90	tr	2	1	3	1	2	1	4	2
		36	36	8	80	2	1	-	3	tr	3	2	5	11
		19 35	54 53	13	86 94	tr -	3	3	6	1	1	1 2	3 2	1
Tanah Hitam		33 33	აა 50	6 8	94 91	-	tr 1	tr 2	tr 3	-	tr 1	2	2 4	tr -
0/C	С	99	-	tr	99	1	tr	-	1	-	-	-	-	tr
		99	-	-	99	tr	1	-	1	-	-	-	-	tr
		20	62	6	88	1	1	tr	2	tr	1	tr	1	7
Sawah Rasau		33	55	5	93	tr	1	tr	1	1	2	1	4	-
u/g	С	26	48	18	92	tr	tr	tr	tr	tr	4	2	6	tr
<u> </u>		32	50	12	94	tr	tr	-	tr	1	3	1	5	tr
BH7	С	33	48	8	89	1	2	tr	3	1	3	tr	4	2
Parambahan	-	38	45	8	91	tr	1	1	2	1	1	tr	2	4

Notes: Tv : telovitrinite, Dv : detrovitrinite, Gv : gelovitrinite, Sf : semifusinite, Scl : sclerotinite, Inert : inertodetrinite, Res : resinite, Cut : cutinite, Sub : suberinite, MM : mineral matter, Tot : total o/c : open cut, u/g : underground

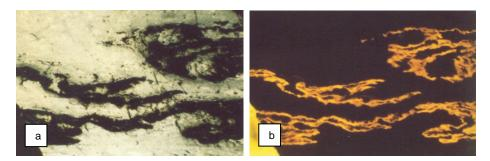


Figure 10 a). Cutinite in vitrinite. Palaeogene Ombilin coal, Rvmax: 0.65%, field width: 0.28mm, reflected white light; b). As for Figure 10a, but in fluorescence mode




Figure 11 a). Detrovitrinite matrix with thin telovitrinite layers associated with semifusinite, sclerotinite, resinite and sporinite. Neogene Bukit Asam coal, Rvmax: 0.41%, field width: 0.22mm, reflected white light; b). As for Figure 11a, but in fluorescence mode

The thermally affected coals have vitrinite content ranges from 90% to 98% with an average of 95%. Telovitrinite is the main type of vitrinite. It is mostly structureless, although some have cell structure. In some cases, vitrinite is layered. Figures 12a, 12b and 12c show textural features of vitrinite, commencing from coals unaffected by contact alteration through to the most strongly thermally affected coals.

The liptinite group constitutes a higher percentage in coals unaffected by contact alteration than in thermally affected coals. Liptinite content of the coals unaffected by contact alteration varies from 2% to 15% with an average of 7%. Thermally affected coals have trace amounts of liptinite. The liptinites include mainly resinite, cutinite, liptodetrinite and suberinite with minor sporinite, fluorinite and rare exsudatinite.




Figure 12 a). Detrovitrinite matrix and sclerotinite in coal not affected by contact alteration. Neogene Bukit Asam coal, Rvmax: 0.41%, field width: 0.36mm, reflected white light; b). Dense vitrinite thermally affected coal. Neogene Bukit Asam coal, Rvmax: 0.89%, reflected white light; c). Pores in vitrinite of thermally affected coal. Neogene Bukit Asam coal, Rvmax: 2.28%, field width: 0.22mm, reflected white light

Inertinite is generally rare in the Bukit Asam coals. Few coals contain more than 5%. Semifusinite is commonly dominant over sclerotinite, inertodetrinite and fusinite. Micrinite and macrinite occur in some coals. Some cells of fungal sclerotinite are filled by resinite and mineral matter. Inertinite of the coals unaffected by contact alteration varies from 1% to 8% with an average of 3%. The high inertinite contents in some seams confirm that aerobic conditions existed for deposition of that seam (Stach *et al.*, 1982). Inertinite contents of all seams in the thermally affected coal suite are similar with an average of 3%.

Mineral matter is rare in the Bukit Asam coals that are from trace to 5% with an average of 2%. It is represented by clay occurring as pods and infilling cell lumens. Traces of pyrite are disseminated throughout the coals. Mineral matter content of thermally affected coals is slightly higher that that of coals unaffected by contact alteration.

To summarize, the liptinite and inertinite contents of the Bukit Asam coals are systematically related to vitrinite content. Liptinite and inertinite contents decrease with increase in vitrinite content. The liptinite content is not related to the inertinite content.

Coal rank

Palaeogene/Ombilin

Most of the Ombilin coals are high volatile bituminous rank (Rvmax of 0.62% to 0.77%), although one coal is subbituminous (Rvmax of 0.55%), as shown in Table 2. This low vitrinite reflectance value is due to the presence of alginite. The rank of isolated coals in the open cut increases sharply into anthracite stage. This change is presumably associated with heating from a local intrusion. Slight variation in vitrinite reflectance occurs laterally due to the depth of burial.

Neogene/Bukit Asam

Vitrinite reflectance of the Bukit Asam coals ranges from 0.30% to 2.60% (Appendix 2). This wide range is due to the intrusion of

andesite body in the area. Vitrinite reflectance of coal not affected by contact alteration ranges from 0.30% to 0.53%. Otherwise, Rvmax of thermally altered coals varies between 0.69% and 2.60%. Vitrinite reflectances between 0.40% and 0.50% are dominant at the Bukit Asam area. The pattern of vitrinite reflectance variation over the Bukit Asam Coalfield is similar for different seams. The main trend is for rank to increase towards the south of the area, which is in the vicinity of the andesite intrusion. To the north and to the west of the Bukit Asam area, vitrinite reflectance decreases gradually with Rvmax of 0.35% and 0.40%. Vitrinite reflectance also shows a marked difference between the upper and lower seams. This difference is due to differences in stratigraphic position and the effect of heating from the andesite intrusion.

B. Kalimantan

Maceral analyses were carried out for Palaeogene and Neogene coals of East and South Kalimantan Coalfields. The Palaeogene and Neogene coals consist mostly of vitrinite and liptinite with rare inertinite. Vitrinite and inertinite contents decrease slightly from Neogene to Palaeogene coals. On the other hand, liptinite and mineral matter contents increase slightly from Neogene to Palaeogene coals. Liptinites in the Palaeogene coals have yellow to orange fluorescence, whereas Neogene coals have green to yellow fluorescence. Sporinite is dominant in Palaeogene coals but is rare in Neogene coals.

Generally, the rank of the Kalimantan Tertiary coals depends largely on the geological age. Reflectance measurements on the Palaeogene coals of East and South Kalimantan indicate that there is а substantial difference in rank between Palaeogene and Neogene coals. The Palaeogene coals are subbituminous to high volatile bituminous rank (Rvmax of 0.53% to 0.67%); whereas Neogene coals are brown to subbituminous rank (Rvmax of 0.30% to 0.57%). The generally lower rank of the Neogene is a major difference between Neogene and Palaeogene coals.

LOCATION	SEAM	Rvmax (%)	RANGE	RANK
Tanah Hitam	А	0.63	0.57-0.69	High volatile bituminous
o/c	A	0.64	0.59-0.70	High volatile bituminous
		0.62	0.54-0.70	High volatile bituminous
		0.68	0.62-0.74	High volatile bituminous
Sawah Rasau	А	0.71	0.60-0.72	High volatile bituminous
u/g	A	0.64	0.58-0.70	High volatile bituminous
		0.67	0.60-0.74	High volatile bituminous
		0.68	0.60-0.82	High volatile bituminous
Tanah Hitam		0.62	0.57-0.69	High volatile bituminous
	B1	0.64	0.57-0.69	High volatile bituminous
0/0		0.64	0.56-0.70	High volatile bituminous
Sawah Rasau	B1	0.55	0.46-0.63	Sub-bituminous
u/g	BI	0.65	0.59-0.71	High volatile bituminous
Tanah Hitam	Do	0.68	0.61-0.75	High volatile bituminous
o/c	B2	0.64	0.59-0.71	High volatile bituminous
a		0.71	0.66-0.80	High volatile bituminous
Sawah Rasau	B2	0.71	0.61-0.80	High volatile bituminous
u/g		0.62	0.54-0.71	High volatile bituminous
		0.71	0.65-0.78	High volatile bituminous
		0.70	0.64-0.78	High volatile bituminous
BH7		0.72	0.67-0.78	High volatile bituminous
BH7 Parambahan	В	0.75	0.70-0.81	High volatile bituminous
raramuandh		0.76	0.72-0.87	High volatile bituminous
		0.77	0.69-0.83	High volatile bituminous
		0.77	0.72-0.82	High volatile bituminous
		0.64	0.56-0.73	High volatile bituminous
		0.63	0.57-0.67	High volatile bituminous
Tanah Hitam	С	0.62	0.57-0.66	High volatile bituminous
o/c	0	4.69	4.59-4.77	Anthracite
		3.39	3.30-3.51	Anthracite
		0.68	0.60-0.79	High volatile bituminous
Sawah Rasau		0.64	0.59-0.75	High volatile bituminous
u/g	С	0.70	0.65-0.77	High volatile bituminous
a, 9		0.68	0.61-0.75	High volatile bituminous
BH7	С	0.75	0.69-0.84	High volatile bituminous
Parambahan	C	0.77	0.73-0.81	High volatile bituminous
· · · ·				

Table 2. Rank of the Palaeogene Ombilin coals

Notes: o/c-open cut, u/g: underground

Coal type

Palaeogene/East and South Kalimantan

Maceral analyses of different Palaeogene coals from East and South Kalimantan were carried out to illustrate a variation of the maceral composition (Table 3). Vitrinite is the dominant constituent of Palaeogene coals in East and South Kalimantan. The vitrinite content ranges from 80% to 88% with an average of 84% in East Kalimantan and between 76% and 94% with an average of 83% in South Kalimantan. Liptinite constitutes from 6% to 13% with an average of 10% in East Kalimantan and between 3% and 19% with an average of 12% in South Kalimantan. Inertinite is rare with few samples containing more than 5%. Mineral matter including clay and pyrite is common that is over 5% in some samples.

Telovitrinite occurs as thin isolated bands in thicker layers with a detrovitrinite matrix. Gelovitrinite, mainly corpovitrinite and porigelinite, is scattered throughout the coals. It is mostly associated with suberinite.

Liptinite of Palaeogene coals is dominated by cutinite, sporinite and resinite. However, suberinite and liptodetrinite are each dominant in some occurrences. Resinite constitutes up to 3% in East Kalimantan and over 7% in South Kalimantan. The resinite commonly occurs as rodlets and infilling cell lumens. It has yellow to orange fluorescence (Figures 13a and 13b). Cutinite that has weak yellow to orange fluorescence constitutes up to 6% of some coals. It is present as the thin cuticle. Sporinite is significantly high, up to 6% in South Kalimantan and 3% in East Kalimantan.

Semifusinite, sclerotinite and inertodetrinite are the dominant inertinite macerals; whilst fusinite and micrinite are only present in some coals. Semifusinite commonly forms thin layers or lenses isolated in a detrovitrinite matrix. The semifusinite constitutes a trace to 2%. Sclerotinite constitutes from 1% to 2% and is mostly disseminated throughout the coals. Inertodetrinite content ranges between a trace and 2%. It is evenly disseminated throughout the coals. Fusinite occurs as isolated lenses.

Mineral matter including clay and pyrite is significantly common in Palaeogene coals. The mineral matter content ranges from 1% to 6% with an average of 3%. However, some coals contain 11% of mineral matter. It mostly forms as pods disseminated throughout the coals and in some cases infilling cell lumens.

In summary, the liptinite and inertinite contents of East and South Kalimantan Palaeogene coals are systematically related to vitrinite content. Liptinite and inertinite contents decrease with increase in vitrinite content. The liptinite content is not related to the inertinite content.

Neogene/East and South Kalimantan

Petrographic studies on the coals from East and South Kalimantan indicate that all the coals have high vitrinite content, common liptinite and rare inertinite. Mineral matter, mainly clay and pyrite, is present.

Vitrinite of East Kalimantan Neogene coals ranges from 75% to 95% with average of 86% and in South Kalimantan, Neogene coals ranges from 87% to 90% with an average of 88% (Table 4). Vitrinite mostly occurs as thick layers with a detrovitrinite matrix interbedded with thin bands of telovitrinite. In some cases, thick massive telovitrinite is present with the detrovitrinitedominated coal. Gelovitrinite occurs as small discrete masses throughout the coals.

T-1-1- 0	Manager I and a second solution	(D	t and O and b Kaller and an and
Table 3.	Maceral compositio	n of Palaeogene Eas	st and South Kalimantan coals

							N	laceral						Mineral
Sample Number	Location	Vit	rinite	(%)		Inertir	nite (%	»)		E	kinite (⁴	%)		Mineral Matter
		ΤV	DV	GV	SF	Fus	Scl	Inert	Res	Cut	Sub	Spo	Lipt	(%)
1 2 3 4 5 6 7 8	Pasir Basin East Kalimantan	23 36 27 34 21 27 44 42	58 40 46 38 50 48 31 34	6 11 12 9 9 9 8 8	- 1 tr tr tr tr tr	- - - - - -	1 - tr 1 2 1 2 1	tr tr - 2 1 1 1	2 1 2 1 3 2 3 3	5 3 4 2 6 4 5 4	tr 1 tr 2 2 1 1	2 1 2 1 3 2 3	1 tr 1 1 1 1	1 6 4 11 3 2 2 2 2
9 10 11 12 13 14 15	Barito Basin South Kalimantan	41 54 28 27 28 16 22	42 33 49 42 46 48 51	7 9 7 10 8 7	tr - tr - 1 2 tr	- tr - - -	1 tr 1 2 2	1 tr - 1 2 1	1 4 6 2 7 4	3 1 4 5 2 5	tr tr 1 2 2 1	1 2 6 1 7 2	tr tr tr tr tr 1 tr	1 2 3 3 3 5

Note: TV: telovitrinite, DV: detrovitrinite, GV: gelovitrinite

SF : semifusinite, Fus : fusinite, Scl : sclerotinite, Inert : inertinite

Res : resinite, Cut : cutinite, Sub : suberinite, Spo : sporinite, Lipt : liptodetrinite tr : trace




Figure 13 a). Resinite as rodlets and infilling cell lumens in vitrinite. Palaeogene East Kalimantan coal, Rvmax: 0.57%, field width: 0.22mm, reflected white light; b). As for Figure 13a, but in fluorescence mode

• •		Maceral								Mineral				
Sample Number	Location	Vitrinite (%)			Inertinite (%)			Exinite (%)				Matter		
Number		ΤV	DV	GV	SF	Fus	Scl	Inert	Res	Cut	Sub	Spo	Fluo	(%)
1		25	47	15	1	-	tr	1	3	3	3	1	tr	1
2		25	50	12	2	-	1	2	3	3	1	-	1	tr
3		39	36	7	3	-	1	2	3	5	1	tr	2	1
4		46	29	8	1	tr	1	-	3	7	1	-	3	1
5		41	37	12	2	tr	-	-	2	2	tr	-	3	1
6		63	23	5	tr	-	tr	tr	2	1	tr	-	4	1
7		73	12	6	1	-	tr	-	3	1	-	-	2	1
8		46	29	8	1	tr	tr	1	2	7	1	-	2	2
9		40	38	6	tr	-	1	1	3	3	1	tr	3	1
10	Pasir	31	44	15	1	-	tr	1	2	3	1	-	1	1
11	Basin	43	41	11	1	-	tr	1	tr	1	tr	tr	-	1
12	East	26	40	9	8	1	2	5	1	4	1	-	-	1
13	Kalimantan	48	36	10	3	-	-	1	tr	1	tr	-	tr	1
14		26	58	8	tr	-	tr	1	1	3	1	tr	tr	tr
15		49	29	10	1	-	tr	2	3	3	1	tr	tr	1
16		53	30	6	1	-	tr	1	1	1	-	1	3	1
17		36	45	7	2	1	-	2	2	1	1	tr	1	1
18		45	37	9	2	tr	1	2	1	1	tr	-	1	1
19		16	53	9	4	1	1	3	2	3	1	tr	4	1
20		29	47	7	1	-	tr	1	3	8	1	tr	1	2
21		30	43	9	-	-	-	-	6	4	1	-	3	2
22		31	47	8	2	-	1	2	3	3	tr	1	1	1
23	Barito	29	50	8	tr	_	1	1	4	1	1	1		2
23 24	Basin	29 32	50 50	о 8	1	-	1	2	4	-	2	1	-	2 1
24 25	South Kalimantan	32 26	50 52	8 10	2	- 1	1	2	2 1	tr 3	∠ tr	1	-	1

 Table 4.
 Maceral composition of Neogene East and South Kalimantan coals

Note: TV: telovitrinite, DV: detrovitrinite, GV: gelovitrinite

SF : semifusinite, Fus : fusinite, Scl : sclerotinite, Inert : inertinite

Res : resinite, Cut : cutinite, Sub : suberinite, Spo : sporinite, Fluo: fluorinite, tr : trace

Liptinite of East Kalimantan Neogene coals varies between 2% and 15% with an average of 8% and in South Kalimantan, Neogene coals range from 5% to 8% with an average of 6%. Resinite, cutinite and suberinite are the dominant liptinite macerals; and sporinite, liptodetrinite and fluorinite are rare. Exsudatinite occurs in trace amounts in a few coals. Resinite content varies between a trace and 6% with an average of 2%. It mostly occurs as discrete small bodies (less than 0.06mm) throughout the coals. Some resinite infilling cell lumens occurs as distinct layers (Figures 14a and 14b). The resinite has low reflectance and fluoresces greenish yellow to yellow.

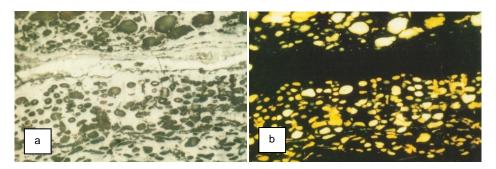


Figure 14 a). Resinite infilling cell lumens in distinct layers with telovitrinite. Neogene East Kalimantan coal, Rvmax: 0.46%, field width: 0.28mm, reflected white light; b). As for Figure 14a, but in fluorescence mode

Inertinite is rare in Neogene coals, with few coals containing over 5%. Semifusinite is the dominant inertinite maceral and it mostly occurs as thin layers or lenses isolated in detrovitrinite matrix. In some cases, the semifusinite occurs as thin to thick layers interbedded with thin bands of telovitrinite. Sclerotinite constitutes a trace to 1%. It is commonly scattered throughout the coals, but some local concentrations occur. Inertodetrinite (up to 4%) is disseminated throughout the coals. Fusinite, micrinite and macrinite are traces in some coals.

To summarize, the liptinite and inertinite contents of East and South Kalimantan Neogene coals are systematically related to vitrinite content. Liptinite and inertinite contents decrease with increase in vitrinite content. The liptinite content is not associated with inertinite content.

Coal rank

Palaeogene/East and South Kalimantan

Vitrinite reflectances of the East and South Kalimantan Palaeogene coals range between 0.53% and 0.67% (Table 5). As compared South Kalimantan with Palaeogene coals, the vitrinite reflectance of East Kalimantan Palaeogene coals is higher. Rvmax of East Kalimantan Palaeogene coals ranges from 0.57% to 0.67%; whereas the South Kalimantan Palaeogene coals range between 0.53% and 0.64%. Slight change in vitrinite reflectance in the South Kalimantan Palaeogene coals is due to the thicker cover/overburden on the high-rank coals. Vitrinite reflectance increases slightly from top to bottom of some individual seams in South Kalimantan. Vitrinite reflectances of East Kalimantan coal seams do not show any trends. This means that the effect of temperature acting over a period of time did not vary within East Kalimantan coal seams and that type differences are small. However, in general, vitrinite reflectance trends of both East and South Kalimantan Palaeogene coals are the same. Rvmax increases slightly from top to base of the sequences.

Neogene/East and South Kalimantan

Vitrinite reflectances of East and South Kalimantan Neogene coals are similar (Rvmax of 0.30% to 0.47%), as provided in Table 6. However, vitrinite reflectance is higher in some coals in East Kalimantan (Rvmax of 0.48% to 0.57%). Vitrinite reflectance of both coals increases slightly from the top to the base of the sequence. This increase is caused by the greater thickness of cover over the seams showing high rank. Vitrinite reflectances of South Kalimantan Neogene coals show the same trend as that for the East Kalimantan Neogene coals.

C. Java

Maceral analyses of western Java/south Banten Palaeogene and Neogene coals indicate that vitrinite is the dominant maceral over liptinite and inertinite is rare. Mineral matter, mainly clay and pyrite, is significantly high.

The Palaeogene sequence contains the major coals of western Java/south Banten Coalfield. The Neogene coals are also present in northern Banten. Vitrinite reflectance of the Palaeogene south Banten coals is higher than that of the Neogene

north Banten coals due to the andesite intrusion and stratigraphic aspect.

Coal type

Vitrinite of Palaeogene coals varies between 71% and 93% with an average of 88% and

the vitrinite of Neogene coals ranges from 81% to 91% with an average of 87% (Table 7). The vitrinite mostly occurs as thick layers with a detrovitrinite matrix interbedded with thin layers of telovitrinite. Gelovitrinite including corpovitrinite and porigelinite is present throughout the coals.

Sample Number	Location	Vitrinite Reflectance (Rvmax %)	Rank (Australian Standard)
1		0.63	High volatile bituminous
2		0.64	High volatile bituminous
3		0.67	High volatile bituminous
4	Pasir Basin	0.62	High volatile bituminous
5	East Kalimantan	0.57	Sub-bituminous
6		0.61	High volatile bituminous
7		0.62	High volatile bituminous
8		0.62	High volatile bituminous
9		0.64	High volatile bituminous
10		0.64	High volatile bituminous
11	Barito Basin	0.58	Sub-bituminous
12	South Kalimantan	0.56	Sub-bituminous
13	South Kallmantan	0.60	High volatile bituminous
14		0.53	Sub-bituminous
15		0.55	Sub-bituminous

Table 5. Rank of Palaeogene East and South Kalimantan coals

Table 6.	Rank of Neogene	East and South Kalimantan	coals (Australian standard)
----------	-----------------	---------------------------	-----------------------------

Sample Number	Location	Vitrinite Reflectance (Rvmax %)	Rank (Australian Standard)
1		0.47	Sub-bituminous
2		0.46	Sub-bituminous
3		0.40	Sub-bituminous
4		0.45	Sub-bituminous
		•••••	
5		0.45	Sub-bituminous
6		0.42	Sub-bituminous
7		0.40	Sub-bituminous
8		0.46	Sub-bituminous
9		0.43	Sub-bituminous
10		0.45	Sub-bituminous
11	Pasir Basin	0.46	Sub-bituminous
12	East Kalimantan	0.46	Sub-bituminous
13		0.46	Sub-bituminous
14		0.44	Sub-bituminous
15		0.45	Sub-bituminous
16		0.47	Sub-bituminous
17		0.47	Sub-bituminous
18		0.47	Sub-bituminous
19		0.43	Sub-bituminous
20		0.41	Sub-bituminous
21		0.48	Sub-bituminous
22		0.57	Sub-bituminous
23	Barito Basin	0.30	Brown coal
24	South	0.34	Brown coal
25	Kalimantan	0.47	Sub-bituminous

Resinite and cutinite are the dominant liptinite macerals; and suberinite, sporinite, liptodetrinite, fluorinite and exsudatinite (Figures 15a and 15b) are present in some coals. Sporinite occurs in trace amounts in Neogene coals. The sporinite has greenish vellow to vellow fluorescence. Resinite is the dominant liptinite maceral that is up to 7% in Neogene coals and up to 3% in Palaeogene coals). The resinite of Palaeogene coals mostly occurs as discrete small bodies (less than 0.06mm) of various shapes. In contrast, the resinite of Neogene coals is commonly concentrated in distinct layers. The resinite of both Palaeogene and Neogene coals has greenish yellow to yellow fluorescence.

Inertinite content of the Palaeogene coals of western Java is higher than that of Neogene coals. The inertinite maceral includes semifusinite, sclerotinite and inertodetrinite. The semifusinite content of Palaeogene coals is up to 3% and that in Neogene coals is up to 1%. Sclerotinite and inertodetrinite of Palaeogene coals are up to 2% and Neogene coals are up to 1%. Both sclerotinite and inertodetrinite are scattered throughout the coals. Some cell lumens of the sclerotinite are infilled by mineral matter. Inertodetrinite occurs as small high reflecting particles (less than 0.02mm).

Mineral matter of Palaeogene coals (mainly clay and pyrite) varies between 1% and 6% with an average of 4%. Some coals contain up to 13% mineral matter. Neogene coals constitute 1% mineral matter. The clay and pyrite (consists of framboidal and massive grain structures) mostly occur as pods disseminated throughout the coals. In some cases, they infill cell lumens.

Age	Location		Vitrir	nite (%	6)		Inerti	nite (%)		Liptin	ite (%)		MM (%)
		Τv	Dv	Gv	Tot	Sf	Scl	Inert	Tot	Res	Cut	Sub	Tot	
		70	18	5	93	tr	tr	1	1	1	3	-	4	2
		60	22	5	87	1	1	1	3	tr	1	-	1	9
		36	47	5	88	tr	tr	tr	tr	1	2	-	3	8
		37	47	6	90	1	1	1	3	1	1	-	2	4
	Povoh	39	48	5	92	1	1	1	3	1	1	-	2	3
	Bayah	37	40	6	83	tr	tr	tr	tr	2	1	-	3	13
		44	36	8	88	-	tr	tr	tr	-	1	1	2	10
		47	33	8	88	2	1	1	4	1	1	-	2	6
		34	55	5	94	-	1	tr	1	1	3	-	4	2
		54	33	6	93	tr	tr	-	tr	1	1	-	2	4
Palaeogene		35	41	15	91	tr	1	-	1	1	tr	-	1	7
Ū.		36	44	13	93	tr	1	-	1	1	1	-	2	3
	Cimandiri	44	37	9	90	1	1	2	4	2	1	1	4	1
		45	33	11	89	1	1	1	3	3	1	1	5	2
		48	33	9	90	tr	1	1	2	3	1	1	5	2
		51	26	4	81	3	2	2	7	2	6	tr	8	4
		53	16	2	71	3	2	2	7	2	8	tr	10	10
	Cihideung	66	16	3	85	2	2	2	6	tr	7	tr	7	2
	Cinideung	82	9	1	92	1	-	-	1	-	-	tr	tr	7
		96	tr	-	96	-	-	-	-	-	-	-	-	4
		75	16	1	92	1	1	tr	2	-	-	-	-	6
		27	45	8	80	1	1	tr	2	7	5	1	13	1
		31	43	9	83	tr	1	tr	1	6	4	1	11	1
	Deiene	44	37	9	90	1	1	tr	2	3	2	-	5	1
Neogene	Bojong-	47	35	8	90	2	1	tr	3	3	2	-	5	1
0	manik	17	53	15	85	1	1	tr	2	7	3	1	11	1
		46	35	6	87	-	1	-	1	5	4	-	9	1
		19	56	12	87	tr	1	tr	1	6	2	1	9	1

Table 7. Maceral composition of the Palaeogene and Neogene western Java coals

Notes: Tv : telovitrinite, Dv : detrovitrinite, Gv : gelovitrinite, Sf : semifusinite, Scl : sclerotinite, Inert : inertodetrinite, Res : resinite, Cut : cutinite, Sub : suberinite, MM : mineral matter, Tot : total

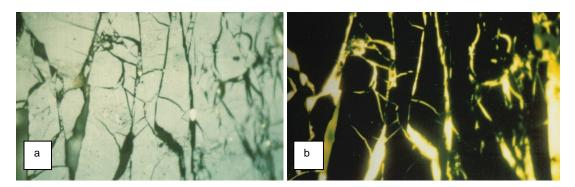


Figure 15 a). Exsudatinite infilling the fractures of vitrinite. Palaeogene western Java coal, Rvmax: 0.65%, field width: 0.28, reflected white light; b). As for Figure 15a, but in fluorescence mode

In summary, the vitrinite, liptinite and inertinite contents of western Java Palaeogene and Neogene coals are systematically related to each other. Liptinite and inertinite contents decrease with increase in vitrinite content. The liptinite content tends to increase in inertinite content.

Coal rank

The Palaeogene coals range from subbituminous to high volatile bituminous rank (Rvmax of 0.53% to 0.83%), as given in Table 8. The Neogene coals are brown to subbituminous rank (Rvmax of 0.34% to 0.41%). Vitrinite reflectance of Palaeogene coals in some areas of south Banten increases locally (Rvmax of 0.99% to 1.33%). This change is associated with an igneous intrusion.

Vitrinite reflectance increases from top to bottom of the Neogene and Palaeogene sequences. The change is caused by the greater thickness of cover over the lower coals.

Discussion

Coal type

The maceral compositions of the various western Indonesian Tertiary coals are slightly different from each other. Two factors can account for these variations, namely: intrusion effect and stratigraphic aspect (Amijaya and Littke, 2006; Susilawati and Ward, 2006; Santoso and Daulay, 2007; Daulay and Santoso, 2008; Sosrowidjojo and Saghafi, 2009). In the thermally affected coals from Ombilin and Bukit Asam Coalfields, liptinite generally cannot be distinguished from vitrinite (Santoso and Daulay, 2007; Daulay and Santoso, 2008). Therefore, both coals appear to contain a high proportion of vitrinite that ranges from 90% to 99%. Nevertheless, thermally unaffected coals from both coalfields contain 75% to 90% vitrinite. Liptinite maceral is common in coals unaffected by contact alteration with some coals containing up to 15% liptinite. In contrast, thermally affected coals have trace amounts of liptinite. Fluorinite and exsudatinite are prominent in some of the western Indonesian coals and occur in association with vitrinite.

The exsudatinite occurrences indicate that significant hydrocarbon generation occurs within some terrestrial sourced organic matter at relatively low rank (Amijaya and Littke, 2006; Susilawati and Ward, 2006; Sosrowidjojo and Saghafi, 2009). Both thermally affected and unaffected coals contain rare inertinite with some coals containing up to 5%. In some cases, coals with high inertinite content have a relatively high amount of mineral matter. It is suggested that this is the result of peat ablation in relatively oxidizing environments providing an unfavorable balance between the rate of accumulation of organic material and mineral matter.

AGE	LOCATION	RANK
		High volatile bituminous
	Poych	High volatile bituminous
	Bayah	High volatile bituminous
		High volatile bituminous
Palaeogene		High volatile bituminous
0		High volatile bituminous
	Cimandiri	High volatile bituminous
		High volatile bituminous
		High volatile bituminous
		Sub-bituminous
		Sub-bituminous
	Cibidayaa	Sub-bituminous
	Cihideung	Sub-bituminous
		Medium volatile bituminous
		High volatile bituminous
		Sub-bituminous
		Sub-bituminous
		Brown coal
Neogene	Bojongmanik	Brown coal
0		Brown coal
		Brown coal
		Brown coal

Table 8. Rank of the Palaeogene and Neogene western Java coals

The western Indonesian Tertiary coals are divided into Palaeogene and Neogene coals. The most obvious trend for the Sumatran and western Java coals is the decrease in the proportion of liptinite and the increase in the proportion of vitrinite from Neogene to Palaeogene (Santoso and Daulay, 2007; Daulay and Santoso, 2008). In contrast, in the Kalimantan coals, the main trend is the increase in the proportion of liptinite and decrease in the proportion of vitrinite from Neogene to Palaeogene (Santoso and Daulay, 2005b, 2005c; Moore, Bowe and Nas, 2014; Santoso, 2015). Vitrinite in the coals unaffected by contact alteration (including Palaeogene and Neogene) comprises thick detrovitrinite matrix interbedded with thin bands of telovitrinite. In some cases, thin bands and lenses of telovitrinite are isolated in the detrovitrinite matrix. Vitrinite of thermally affected coals is mostly structureless, massive and few contain pores.

The dominance of vitrinite in western Indonesian Tertiary coals is indicative of forest type vegetation in a humid tropical zone, without significant dry events throughout. Vitrinite-rich coal in some cases has a high content of mineral matter. Belkin et al. (2009), Widodo et al. (2010) and Moore et al. (2014) noted that many seams deposited in areas of rapid subsidence have both high vitrinite content and a high mineral content present as discrete dirt bands.

Coal rank

Despite their short geological history, the western Indonesian Tertiary coals exhibit variable vitrinite reflectances, apparently due to igneous intrusion and stratigraphic factors (Amijaya and Littke, 2006; Susilawati and Ward, 2006; Santoso and Daulay, 2007; Daulay and Santoso, 2008; Belkin *et al.*, 2009; Sosrowidjojo and Saghafi, 2009). From the petrographic characteristics, the western Indonesian Tertiary coals can be divided into three groups, namely Neogene, Palaeogene and thermally altered coals. The Neogene coals have vitrinite reflectances ranging from 0.30% to 0.57% and vitrinite contents ranging

from 75% to 96%. Most of the western Indonesian coals belong to this group. The Palaeogene coals have vitrinite reflectances between 0.53% and 0.83%. Vitrinite content is similar to that of the Neogene coals. The Palaeogene coals include all coals in the Ombilin and Pasir Basins and some coals from the Barito Basin and the western Java Coalfields. The vitrinite reflectances range listed above of the two groups: refer to coals that have not been affected by local contact metamorphic effects (Amijaya and Littke, 2006; Susilawati and Ward, 2006; Belkin et al., 2009; Sosrowidjojo and Saghafi, 2009). The thermally altered generally have vitrinite reflectances of more than 0.83% and vitrinite contents of more than 85%. Some coals from Bukit Asam, Ombilin and western Java Coalfields are in this group (Susilawati and Ward, 2006; Santoso and Daulay, 2007; Daulay and Santoso, 2008). In these areas, a more rapid and thorough alteration has taken place where bodies of igneous rock have intruded the Tertiary sequences. As a result, coal of lower rank has been metamorphosed to bituminous or anthracite rank. The extent of rank increase depends primarily on distance from the intruded igneous rocks. However, it may be related to size and temperature of the intrusion (Amijava and Littke, 2006; Susilawati and Ward, 2006: Sosrowidjojo and Saghafi, 2009). Vitrinite reflectances of heat-affected coals of some areas are illustrated in (Table 9).

Table 9.Vitrinite reflectances of some westernIndonesian heat-affected coals

	% Rvmax						
Coalfields	Unaffected Coal	Thermally Affected Coal					
Bukit Asam Ombilin Western Java	0.30-0.53 0.55-0.77 0.34-0.83	0.69-2.63 3.39-4.69 0.99-1.23					

The relationship between vitrinite reflectance and carbon content and specific energy is evident in both Palaeogene and Neogene coals. According to Santoso dan Daulay (2005a, 2005b), carbon content and specific energy of Palaeogene coals are in general higher than those of Neogene coals (Table 10).

Ind	onesian coa	ais	
	Chemical	Analyses	Pango
Age	Carbon (%)	Specific Energy (kcal/kg)	Range Rvmax (%)
Palaeogene Neogene	79.7 69.4	7,200 5,000	0.53-0.83 0.30-0.57

Table 10.	Chemical	analyses	s	and	vitrinite
	reflectance	of	sor	me	western
	Indonesian	coals			

CONCLUSION

Coal type and rank characteristics of the western Indonesian Tertiary coals indicate the influence of geological setting on their characteristics. Indonesian coals of Palaeogene age were deposited in the intermontane basin and continental margin basin. They are interbedded with lacustrine and fluviatile deposits. Neogene coals were deposited in the back deep basin and continental margin basin. They range in sedimentary setting from limnic to deltaic and paralic. The palaeoclimate of Indonesia throughout the Tertiary was humid and tropical.

Vitrinite is the dominant maceral in the coals. lt contains mostly detrovitrinite and telovitrinite with some minor gelovitrinite. Liptinite is common in the coals ranging from 5% to 10%. Resinite is the dominant liptinite maceral in the coals. However, cutinite and suberinite are dominant in some occurrences. Sporinite and liptodetrinite are common and fluorinite is rare in the coals. The coals are also characterized by the presence of other liptinite macerals, like exsudatinite, alginite. Some of the western Indonesian coals, typically Neogene coals, contain more than 5% inertinite. The inertinite includes semifusinite, sclerotinite, fusinite and inertodetrinite. Mineral matter consisting mainly of clay and pyrite is rare in the coals, with few coals containing more than 5%. Type characteristics of the western Indonesian coals more closely resemble other. This suggests that each the characteristics reflect the similarities in age. climate and general features of the peat environment. The proportion of inertinite in the coals suggests differences in the extent of oxidation during the peat stage. A high proportion of vitrinite in the coals indicates that the original plant material consisted essentially of woody plant tissue and the peatification process occurred under relatively wet reducing condition.

The western Indonesian Neogene coals are typically much lower in rank than the Palaeogene coals. The Indonesian Palaeogene coals not affected by contact alteration have vitrinite reflectances between 0.53% and 0.83%; whilst the Neogene coals not affected by contact alteration range from 0.30% to 0.57%. Most of the Neogene coals have vitrinite reflectances in the range of 0.40% to 0.50%.

Vitrinite reflectance of the western Indonesian coals reveals significant increases with depth. Some seams exhibit an increase in vitrinite reflectance from seam top to bottom. In some of the western Indonesian coalfields, the coal seams are locally by igneous activity that has resulted in a wide range of higher rank coals (Rvmax of 0.69% to 4.69%; bituminous to anthracite rank). In the proximity of the intrusions, very high lateral and vertical rank gradients are present.

From the above type and rank characteristics of the western Indonesian Tertiary coals, it is suggested that the coals are generally suited to use for direct combustion. The major utilization potential is power generation.

The rank of the coals is generally low for use as a single component charge in coal carbonization. However, significant reserves of the coals exist, typically Palaeogene coals, which could be added as a minor component with higher grade coking coals.

ACKNOWLEDGMENTS

This research work was carried out at the Laboratory of Coal Petrography, Research and Development Centre, Bandung. It was sponsored by the Ministry of Energy and Mineral Resources. This research was supervised by Prof. Bukin Daulay. His patient suggestion and overall assistance are gratefully acknowledged. Thanks also to Mrs. Nining Sudini Ningrum, M.Sc., Head of the Coal Petrography Laboratory and her staffs for the provision of the laboratory facilities during the research. The authors also wish to acknowledge Mr. Daldiri for drawing some figures in this paper.

REFERENCES

- Amijaya, H. and Littke, R. (2006) "Properties of thermally metamorphosed coal from Tanjung Enim Area, South Sumatra Basin, Indonesia with special reference to the coalification path of macerals," *International Journal of Coal Geology*, 66(4), pp. 271–295. doi: 10.1016/j.coal.2005.07.008.
- Australian Standard (1998) "Coal petrography. Part 2: maceral analysis." Strathfield, NSW, Australia.
- Australian Standard (2000) "Coal petrography. Part 3: methods for microscopical determination of the reflectance of coal macerals." Strathfield, NSW, Australia.
- Belkin, H. E., Tewalt, S. J., Hower, J. C., Stucker, J. D. and O'Keefe, J. M. K. (2009) "Geochemistry and petrology of selected coal samples from Sumatra, Kalimantan, Sulawesi, and Papua, Indonesia," *International Journal of Coal Geology*, 77(3–4), pp. 260–268. doi: 10.1016/j.coal.2008.08.001.
- Darman, H. (2000) *An Outline of the Geology of Indonesia*. Edited by F. H. Sidi. Jakarta: Indonesian Association of Geologists.
- Daulay, B. and Santoso, B. (2008) "Characteristics of selected Sumateran tertiary coals regarding their petrographic analyses," *Indonesian Mining Journal*, 11(10), pp. 1–18.
- Daulay, B., Santoso, B. and Ningrum, N. S. (2015) "Evaluation of selected high rank coal in Kutai Basin, East Kalimantan relating to its coking properties," *Indonesian Mining Journal*, 18(1), pp. 1– 10.
- Daulay, B., Umar, D. F., Santoso, B. and Suganal (2010) "Strategy to maximize use of coal and associated gaseous fuels in South Sumatera Basin," *Indonesian Mining Journal*, 13(3), pp. 119–127.
- Friederich, M. C., Moore, T. A. and Flores, R. M. (2016) "A regional review and new insights into SE Asian Cenozoic coalbearing sediments: Why does Indonesia have such extensive coal deposits?," *International Journal of Coal Geology*, 166(1 September 2016), pp. 2–35. doi: 10.1016/j.coal.2016.06.013.

- Hartono, U. (2012) *Magmatism in Kalimantan*. Bandung: Centre for Geological Survey.
- Katili, J. A. (1980) *Geotectonics of Indonesia-a* modern view. Jakarta: Directorate General of Mines.
- Koesoemadinata, R. P. (1978) "Sedimentary framework of Tertiary coal basins of Indonesia," in *3rd Regional Conference* on Geology and Mineral Resources of *SE Asia.* Bangkok, pp. 621–639.
- Moore, T. A., Bowe, M. and Nas, C. (2014) "High heat flow effects on a coalbed methane reservoir, East Kalimantan (Borneo), Indonesia," *International Journal of Coal Geology*, 131, pp. 7–31. doi: 10.1016/j.coal.2014.05.012.
- Santoso, B. (2010) "Petrographic properties of Palaeogene southern Banten coal seams with regard to geologic aspects," *Indonesian Mining Journal*, 13(2), pp. 47–54.
- Santoso, B. (2011) "Organic petrology of selected coal samples of Eocene Kuaro Formation from Pasir area-East Kalimantan," *Indonesian Mining Journal*, 14(3), pp. 146–153.
- Santoso, B. (2015) Petrologi batubara Sumatera dan Kalimantan: jenis, peringkat dan aplikasi. Jakarta: LIPI Press.
- Santoso, B. and Daulay, B. (2005a) "Factors affecting Tertiary coal quality (with particular case: Banten Coalfields)," *Jurnal Teknologi Mineral dan Batubara*, 13(33), pp. 1–9.
- Santoso, B. and Daulay, B. (2005b) "Significance of type and rank of selected Kutai coals with respect to their utilisation characteristics," *Indonesian Mining Journal*, 8(3), pp. 1–12.
- Santoso, B. and Daulay, B. (2005c) "Type and rank of selected Tertiary Kalimantan coals," *Indonesian Mining Journal*, 8(2), pp. 1–12.

- Santoso, B. and Daulay, B. (2007) "Comparative petrography of Ombilin and Bayah coals related to their origin," *Indonesian Mining Journal*, 10(9), pp. 1–12.
- Santoso, B. and Daulay, B. (2008) "Importance of organic petrology to type and rank of Miocene Asem-Asem coal, South Kalimantan," *Indonesian Mining Journal*, 11(12), pp. 1–10.
- Sosrowidjojo, I. B. and Saghafi, A. (2009) "Development of the first coal seam gas exploration program in Indonesia: Reservoir properties of the Muaraenim Formation, south Sumatra," *International Journal of Coal Geology*, 79(4), pp. 145– 156. doi: 10.1016/j.coal.2009.07.002.
- Stach, E., Mackowsky, M.-T., Teichmüller, M., Taylor, G. H., Chandra, D. and Teichmüller, R. (1982) *Stach's textbook* of coal petrology, Book.
- Susilawati, R., Evans, P. N., Esterle, J. S., Robbins, S. J., Tyson, G. W., Golding, S. D. and Mares, T. E. (2015) "Temporal changes in microbial community composition during culture enrichment experiments with Indonesian coals," *International Journal of Coal Geology*, 137, pp. 66–76. doi: 10.1016/j.coal.2014.10.015.
- Susilawati, R. and Ward, C. R. (2006) "Metamorphism of mineral matter in coal from the Bukit Asam deposit, south Sumatra, Indonesia," *International Journal of Coal Geology*, 68(3–4), pp. 171–195. doi: 10.1016/j.coal.2006.02.003.
- S., Oschmann, W., Bechtel, A., Sachsenhofer, R. F., Anggayana, K. and Widodo, Puettmann, W. (2010) "Distribution of sulfur and pyrite in coal seams from Kutai Basin (East Kalimantan, Indonesia): Implications for paleoenvironmental conditions." International Journal of Coal Geology, 81(3), 151–162. pp. doi: 10.1016/j.coal.2009.12.003.

	SEAM	V	/ITRI	NITE (%)	IN	IERTI	NITE (%)	L	IPTIN	TE (%)	MM
LOCATION		Τv	Dv	Gv	Tot	Sf	Scl	Inert	Tot	Res	Cut	Sub	Tot	(%)
Tapuan	hanging	66 26	15 47	5 14	86 87	1 3	tr tr	- 1	1 4	3 1	1 tr	1 3	5 4	2 2
Banko	hanging	31 47 58	52 38 26	5 6 8	88 91 92	2 1 1	tr tr tr	tr - 1	2 1 2	2 1 tr	tr tr -	3 2 3	5 3 3	2 3 1
Air Laya o/c	A1	48 54 50	32 35 19	5 5 17	85 94 86	2 tr 1	- tr tr	tr tr tr	2 tr 1	1 1 1	6 1 8	2 1 tr	3 1 2	tr - 1
SE Balong Hijau o/c	A1	31 27 33	42 49 33	22 17 19	95 93 85	1 3 2	tr tr tr	- tr 1	1 3 3	1 tr 5	1 1 2	tr 1 -	2 2 7	1 1 1
SW Balong Hijau o/c	A1	97 97	-	tr 1	97 98	1 1	1 tr	-	2 1	-	-	-	- -	1 1
Muara Tiga o/c	A1	17 97 56	40 - 33	34 1 7	91 98 96	1 1 -	1 tr tr	- - -	2 1 tr	1 - -	5 - -	tr - tr	6 - tr	1 1 -
Air Laway	A1	43 52 57	35 26 19	7 10 10	85 88 86	1 2 2	tr tr 1	- - tr	1 tr 3	1 2 1	1 - 1	6 3 3	8 5 5	4 3 2
Tapuan	A1	57	22	12	91	1	-	-	1	1	1	3	5	1
Air Laway	A1	55 52 77	26 27 10	9 9 5	90 88 92	3 1 4	1 1 tr	- tr -	4 2 4	1 3 2	1 1 tr	1 3 2	3 7 4	1 1 1
Tapuan	A1	37	31	18	86	4	tr	tr	4	1	-	2	3	2
Air Laway	A1	34 63 36 36	36 22 39 43	11 6 9 10	81 91 84 89	5 1 2 3	1 tr tr tr	1 - 1 1	7 2 3 4	1 1 2 1	- tr tr tr	3 2 2 2	4 3 4 3	2 2 2 1
Suban o/c	A1	97 96	-	-	97 96	- 2	- tr	-	- 2	-	-	-	-	2 1
Air Laya o/c	A1	22	60	8	90	3	1	1	5	2	tr	tr	2	1
Air Laya	A1	46 84 57	24 5 22	15 2 11	85 91 90	4 3 1	1 1 tr	1 1 -	6 5 1	2 - 1	tr - tr	2 - 3	4 - 4	2 5 2
Suban	A1	33	48	12	92	5	tr	tr	5	-	-	-	-	1
Bukit Asam	A1, A2	96	-	1	96	tr	tr	-	tr	-	-	-	-	2
Air Laya	A1	26	56	10	92	2	tr	1	3	1	-	1	2	1
Tapuan	A1	49	22	19	90	7	tr	tr	7	-	-	-	-	1
Air Laya	A1	38 36	40 43	8 11	86 90	2 2	tr tr	1 1	3 3	1 1	tr -	2 1	3 2	4 1
Banko	A1	51 66 58 50 57 45	36 21 14 25 35 24 26	7 8 12 9 7 5 6	94 95 91 92 92 86 77	1 tr tr tr tr tr	tr tr tr 1 tr tr	tr - tr - - -	1 tr Tr 1 tr tr	1 tr 1 2 tr 5 4	- tr 1 - tr 4	2 1 3 2 5 3 7	3 1 5 5 8 15	1 2 2 2 1 1

Appendix 1. Maceral composition of the Neogene Bukit Asam coals

INDONESIAN MINING JOURNAL Vol. 20, No. 1, April 2017 : 1 - 30

LOCATION	SEAM	VITRINITE (%)			IN	IERTI	NITE (%)	L	IPTIN	ITE (%)	MN	
LOCATION		Τv	Dv	Gv	Tot	Sf	Scl	Inert	Tot	Res	Cut	Sub	Tot	(%)
SW Balong Hijau o/c	A2	96 96	tr -	2 1	98 97	tr 1	1 1	-	1 2	tr -	-	-	tr -	tr 1
Muara Tiga o/c	A2	31 30 44 38	44 37 34 27	10 11 16 23	85 78 94 88	10 11 1 5	1 1 tr tr	- - 1 tr	11 12 2 5	tr 4 1 1	1 2 2 2	tr 1 1 -	1 7 4 3	tr 1 tr 1
Air Laway	A2	52 34 59	25 43 21	12 8 8	89 85 88	1 1 4	tr 1 1	- -	1 2 5	1 1 1	- tr 1	4 6 2	5 7 4	3 4 1
Tapuan	A2	44	33	11	88	2	tr	tr	2	2	tr	2	4	1
Air Laway	A2	55 62 49	20 20 28	12 8 10	87 90 87	3 1 2	1 1 tr	tr tr -	4 2 2	tr tr 3	2 - tr	2 2 2	4 2 5	tr 2 5
Tapuan	A2	59	21	9	89	1	1	-	2	2	tr	3	5	3
Air Laway	A2	27 51 25 39	43 29 55 39	16 6 11 11	86 86 91 89	5 2 3 3	1 1 1 1	1 - tr tr	7 3 4 4	1 2 1 tr	- 1 - tr	2 4 2 3	3 7 3 3	1 1 1 1
Suban o/c	A2	98 97	-	-	98 97	1 1	tr 1	-	1 2	-	-	-	-	1 1
Air Laya	A2	44 92	25 -	16 2	85 94	3 3	1 tr	1 -	5 3	2 -	-	3 -	5 -	2 2
Suban	A2	87	-	3	90	5	1	1	7	-	-	tr	tr	2
Air Laya	A2	62	12	13	87	5	tr	1	6	1	-	1	2	2
Tapuan	A2	50	34	9	93	2	-	1	3	tr	1	tr	1	1
Air Laya	A2	35	42	8	85	4	tr	1	5	2	1	2	5	2
Muara Tiga o/c	В	31 38 40	46 32 35	9 18 15	96 88 90	3 1 1	tr - -	1 tr tr	4 1 1	1 2 2	- tr tr	4 3 3	5 5 5	3 2 2
Air Laway	В	48 37 54	31 40 26	8 9 4	87 86 84	2 1 1	1 1 -	- tr -	3 2 1	1 3 6	3 tr 3	tr 3 -	4 6 9	2 1 1
Tapuan	В	59	23	8	90	1	tr	tr	1	1	tr	2	3	2
Air Laway	В	58 26 21 46 18 27	21 43 59 25 64 48	6 15 6 15 8 15	85 84 86 90 90	1 5 2 2 2 3	1 1 1 1 tr	- 1 tr - 1	2 7 4 3 3 4	3 1 2 1 2 1	tr - tr tr tr -	3 2 2 3 1 1	6 3 4 3 2	3 2 1 2 1 1
Air Laway	B1	53	22	10	85	2	1	tr	3	3	2	1	6	2
Suban o/c	B1	96 94 94	- tr 1	- 2 tr	96 96 95	2 tr 2	1 tr 1	- - -	3 tr 3	- - -	- - -	- - -	-	tr 3 1
Air Laya	B1	47 89 54	26 - 29	13 1 6	86 90 89	4 4 1	tr 1 tr	tr - -	4 5 tr	2 - 2	- - tr	2 - 2	4 - 4	2 3 2
Suban	B1	82	7	7	96	1	tr	tr	1	-	-	-	-	3
Bukit Asam	B1	95	-	2	97	1	tr	-	1	-	-	-	-	2

Petrographic Characteristics	of Selected Tertiary	Coals from W	estern Binarko Santoso

	SEAM	V	/ITRIN	NITE (%)	IN	IERTI	NITE (%)	L	IPTIN	TE (%)	MM
LOCATION		Τv	Dv	Gv	Tot	Sf	Scl	Inert	Tot	Res	Cut	Sub	Tot	(%)
Air Laya	B1	49	29	8	86	1	-	tr	1	1	1	4	6	4
Tapuan	B1	72	20	7	99	tr	-	-	tr	-	-	-	-	1
Air Laya	B1	35	49	7	91	2	tr	1	3	1	-	1	2	1
Banko	B1	59 41	5 34	30 10	94 85	1 2	tr 1	-	1 3	1 2	- tr	2 5	3 7	1 2
Air Laway	B1	49	27	11	87	3	1	tr	4	2	1	1	4	2
Air Laya	B2	40 75 52	40 13 22	7 4 14	87 92 88	2 3 2	1 tr tr	tr - tr	3 3 2	3 - 2	1 - tr	2 - 2	6 - 4	2 4 2
Suban	B2	95	-	tr	95	1	1	tr	-	-	-	-	-	2
Bukit Asam	B2	95	-	1	96	tr	1	-	-	-	-	-	-	3
Air Laya	B2	20	65	6	91	2	1	tr	3	1	1	1	3	1
Tapuan	B2	97	-	-	97	tr	tr	-	tr	-	-	-	-	2
Air Laya	B2	30 45	48 25	10 17	88 87	4 2	tr tr	tr 1	4 3	2 1	1 tr	2 3	5 4	1 1
Muara Tiga o/c	С	97 97	-	-	97 97	1 tr	1 1	-	2 1	-	-	-	-	1 1
Air Laway	С	54 40 63 62 51 69 30 40 47 8	26 41 19 18 33 19 39 33 33 72	6 5 5 7 5 14 9 9	86 86 87 88 91 93 83 82 89 89	2 3 2 3 1 4 4 1 1	tr tr 1 tr 1 1 1 tr	1 tr tr tr 1 1	3 3 4 1 2 6 6 2 2	1 1 2 3 2 - 2 2 3 1	2 tr 1 tr tr tr 1	tr 3 2 2 1 2 2 3 2 2	3 4 5 4 1 4 4 6 3	1 2 1 tr 3 4 2 2 1 2
Air Laya	С	47 86 20	27 - 59	13 4 9	87 90 86	2 3 1	- tr tr	1 - 1	3 3 2	2 - 1	tr - 1	2 - 3	4 - 5	2 6 2
Bukit Asam	С	95	-	1	96	1	tr	-	-	-	-	-	-	2
Air Laya	С	39 49 36	37 32 36	14 10 9	90 91 81	2 1 5	1 1 tr	- 1 tr	3 2 tr	1 tr 1	tr - 3	2 3 2	3 3 6	2 2 3
Banko	С	53 51 47	29 32 28	8 5 7	90 88 82	tr 1 1	1 1 tr	- - -	1 2 1	2 2 3	- - tr	2 3 8	4 5 11	2 2 2

Notes: Tv : telovitrinite, Dv : detrovitrinite, Gv : gelovitrinite, Sf : semifusinite, Scl : sclerotinite, Inert : inertodetrinite, Res: : resinite, Cut : cutinite, Sub : suberinite, MM : mineral matter, Tot : total o/c : open cut, u/g : underground, tr: trace

LOCATION	SEAM	Rvmax (%)	RANGE	RANK
Tapuan	Hanging	0.38	0.35-0.45 0.38-0.48	Brown coal Sub-bituminous
		0.41	0.37-0.46	Sub-bituminous
Banko	Hanging	0.36	0.30-0.41	Brown coal
Danko	rianging	0.38	0.34-0.43	Brown coal
		0.49	0.43-0.54	Sub-bituminous
Air Laya o/c	A1	0.47	0.40-0.52	Sub-bituminous
/ III Edya 0/0	,,,,	0.46	0.40-0.51	Sub-bituminous
		0.41	0.36-0.47	Sub-bituminous
SE Balong	A1	0.41	0.36-0.52	Sub-bituminous
Hijau o/c	,,,,	0.40	0.36-0.45	Sub-bituminous
SW Balong		1.73	1.67-1.77	Low-volatile bituminous
Hijau o/c	A1	1.61	1.52-1.66	Low-volatile bituminous
r njad 6/6		0.42	0.37-0.49	Sub-bituminous
Muara Tiga o/c	A1	0.38	0.35-0.42	Brown coal
indara riga 0/0	,,,,	0.40	0.36-0.44	Sub-bituminous
		0.40	0.33-0.41	Brown coal
Air Laway	A1	0.37	0.33-0.43	Brown coal
All Laway		0.37	0.38-0.46	Sub-bituminous
Tapuan	A1	0.42	0.41-0.51	Sub-bituminous
Tapuan		0.43	0.38-0.47	Sub-bituminous
Air Laway	A1	0.41		Sub-bituminous
	AI	0.43	0.39-0.47 0.39-0.47	Sub-bituminous
Tanuan	A 4			
Tapuan	A1	0.43	0.39-0.48	Sub-bituminous
		0.39	0.35-0.42	Brown coal
Air Laway	A1	0.35	0.31-0.40	Brown coal
		0.36	0.32-0.39	Brown coal
		0.40	0.36-0.44	Sub-bituminous
Suban o/c	A1	2.34	2.29-2.44	Semi-anthracite
		2.32	2.21-2.42	Semi-anthracite
Air Laya o/c	A1	0.41	0.37-0.47	Sub-bituminous
.		0.44	0.39-0.50	Sub-bituminous
Air Laya	A1	1.44	1.39-1.49	Medium-volatile bituminous
		0.43	0.39-0.47	Sub-bituminous
Suban	A1	0.84	0.77-0.91	High-volatile bituminous
Bukit Asam	A1+A2	1.99	1.85-2.06	Low-volatile bituminous
Air Laya	A1	0.45	0.40-0.52	Sub-bituminous
Tapuan	A1	0.77	0.70-0.87	High-volatile bituminous
Air Laya	A1	0.42	0.38-0.46	Sub-bituminous
All Laya		0.42	0.37-0.50	Sub-bituminous
		0.44	0.41-0.49	Sub-bituminous
		0.40	0.36-0.44	Sub-bituminous
		0.37	0.33-0.42	Brown coal
Banko	A1	0.42	0.37-0.48	Sub-bituminous
		0.41	0.35-0.47	Sub-bituminous
		0.43	0.38-0.47	Sub-bituminous
		0.45	0.39-0.52	Sub-bituminous
SW Balong	A2	1.00	0.93-1.04	High-volatile bituminous
Hijau o/c	~~	0.98	0.93-1.03	High-volatile bituminous
		0.41	0.36-0.45	Sub-bituminous
Muoro Tire	A 0	0.40	0.37-0.44	Sub-bituminous
Muara Tiga	A2	0.40	0.36-0.45	Sub-bituminous
		0.40	0.36-0.47	Sub-bituminous
		0.42	0.37-0.47	Sub-bituminous
		0.42		
Air Lawav	A2			Brown coal
Air Laway	A2	0.42 0.38 0.44	0.35-0.41 0.39-0.48	Brown coal Sub-bituminous

Appendix 2. Rank of the Neogene Bukit Asam coals

LOCATION	SEAM	Rvmax (%)	RANGE	RANK
		0.43	0.38-0.48	Sub-bituminous
Air Laway	A2	0.41	0.38-0.45	Sub-bituminous
		0.45	0.40-0.48	Sub-bituminous
Tapuan	A2	0.42	0.38-0.47	Sub-bituminous
•		0.39	0.36-0.42	Brown coal
A		0.39	0.36-0.42	Brown coal
Air Laway	A2	0.41	0.35-0.44	Sub-bituminous
		0.40	0.36-0.44	Sub-bituminous
a		2.32	2.24-2.45	Semi-anthracite
Suban o/c	A2	2.18	2.10-2.23	Semi-anthracite
		0.44	0.37-0.50	Sub-bituminous
Air Laya	A2	1.26	1.12-1.32	Medium-volatile bituminous
-)		0.43	0.38-0.49	Sub-bituminous
Suban	A2	0.89	0.80-0.95	High-volatile bituminous
Air Laya	A2	0.48	0.43-0.55	Sub-bituminous
Tapuan	A2	0.69	0.61-0.75	High-volatile bituminous
	A2	0.00		
Air Laya	74	0.44	0.40-0.49 0.38-0.47	Sub-bituminous Sub-bituminous
Muara Tiga o/c	В	0.43	0.38-0.47	Sub-bituminous
wuara riga o/c	D			
		0.40	0.36-0.45	Sub-bituminous
	P	0.39	0.36-0.42	Brown coal
Air Laway	В	0.43	0.38-0.47	Sub-bituminous
-		0.42	0.38-0.49	Sub-bituminous
Tapuan	В	0.44	0.39-0.51	Sub-bituminous
		0.41	0.38-0.46	Sub-bituminous
	В	0.40	0.37-0.44	Sub-bituminous
	2	0.40	0.37-0.45	Sub-bituminous
Air Laway		0.39	0.31-0.40	Brown coal
		0.41	0.37-0.45	Sub-bituminous
		0.41	0.37-0.47	Sub-bituminous
		0.43	0.39-0.48	Sub-bituminous
		2.60	2.50-2.70	Anthracite
Suban o/c	B1	2.41	2.30-2.53	Semi-anthracite
		2.55	2.47-2.63	Anthracite
		0.43	0.39-0.49	Sub-bituminous
Air Laya	B1	1.70	1.64-1.75	Low-volatile bituminous
		0.43	0.39-0.49	Sub-bituminous
Suban	B1	1.07	1.01-1.13	High-volatile bituminous
Bukit Asam	B1	2.19	2.09-2.29	Semi-anthracite
Air Laya	B1	0.48	0.41-0.59	Sub-bituminous
Tapuan	B1	1.40	1.34-1.52	Medium-volatile bituminous
Air Laya	B1	0.44	0.40-0.49	Sub-bituminous
j		0.44	0.38-0.49	Sub-bituminous
Banko	B1	0.42	0.43-0.64	Sub-bituminous
Airlawov	B2			Sub-bituminous
Air Laway	DZ	0.43	0.39-0.49	
Airloug	D0	0.49	0.42-0.56	Sub-bituminous
Air Laya	B2	1.72	1.66-1.78	Low-volatile bituminous
Out	DC	0.44	0.39-0.51	Sub-bituminous
Suban	B2	1.25	1.20-1.33	Medium-volatile bituminous
Bukit Asam	B2	2.25	2.17-2.35	Semi-anthracite
Air Laya	B2	0.51	0.44-0.57	Sub-bituminous
Tapuan	B2	2.05	1.97-2.12	Semi-anthracite
Air Laya	B2	0.45	0.40-0.52	Sub-bituminous
ni Laya		0.42	0.38-0.47	Sub-bituminous
Muara Tina a/a	С	1.46	1.40-1.54	Medium-volatile bituminous
Muara Tiga o/c				
Muara Tiga o/c Muara Tiga	C	1.55	1.46-1.62	Low-volatile bituminous

INDONESIAN MINING JOURNAL Vol. 20, No. 1, April 2017 : 1 - 30

LOCATION	SEAM	Rvmax (%)	RANGE	RANK
Air Laway	С	0.42	0.37-0.48	Sub-bituminous
		0.43	0.38-0.47	Sub-bituminous
		0.44	0.39-0.48	Sub-bituminous
		0.47	0.41-0.54	Sub-bituminous
		0.45	0.40-0.50	Sub-bituminous
		0.89	0.81-0.97	High-volatile bituminous
		0.42	0.38-0.47	Sub-bituminous
		0.41	0.35-0.48	Sub-bituminous
		0.45	0.39-0.50	Sub-bituminous
		0.42	0.39-0.47	Sub-bituminous
		0.45	0.40-0.51	Sub-bituminous
Air Laya	С	1.78	1.66-1.85	Low-volatile bituminous
		0.45	0.39-0.50	Sub-bituminous
Bukit Asam	С	2.28	2.19-2.36	Semi-anthracite
Air Laya	С	0.51	0.46-0.58	Sub-bituminous
		0.47	0.40-0.54	Sub-bituminous
		0.43	0.38-0.50	Sub-bituminous
Banko	С	0.41	0.36-0.50	Sub-bituminous
		0.41	0.37-0.47	Sub-bituminous
		0.41	0.37-0.45	Sub-bituminous

Note: o/c - open cut